

LAND FOR SALE

60.22 Acres Dubuque County, Iowa



AUCTION DATE, TIME & PLACE

Date: Sunday, Jan. 24, 2016 Time: 1:00 p.m. Auction Site: Subject Property/Heated Building Address: 27516 Gertrude Lane Farley, Iowa 52046

AUCTION INFORMATION Method of Sale

Property will be offered in one parcel
Seller reserves the right to refuse any and all bids.

Seller:

Gertrude A. Urbain Irrevocable Trust

Agency

McDonough Real Estate and their representatives are agents of the Seller.

Terms of Possession

10% down payment required the day of sale. Successful bidders are purchasing with no financing contingencies and must be prepared for cash settlement of their purchase on or about March 1, 2016. Possession of all land will begin at closing.

Announcements

Information provided herein was obtained from sources deemed reliable, but the Auctioneer makes no guarantees as to its accuracy. Prospective bidders are urged to fully inspect the property and to rely on their own conclusions. Announcements made the day of the auction will take precedence over previously printed material and/or oral statements. Bidding increments are at the discretion of the Auctioneer. Acreage figures are based on information currently available, but are not guaranteed.

Land Viewing

Contact McDonough Real Estate for a brochure or an appointment to view the property.

The information gathered for this brochure is from sources deemed reliable, but cannot be guaranteed by McDonough Real Estate, or its staff. All acres are considered more or less, unless otherwise stated.



Michael W. McDonough Iowa Licensed Real Estate Broker 202 West 1st Street, Suite 150 Monticello, Iowa 52310 319-465-4761 Office 319-480-0303 Cell

Aerial Photo





Michael W. McDonough Iowa Licensed Real Estate Broker

202 West 1st Street, Suite 150 Monticello, Iowa 52310 319-465-4761 Office 319-480-0303 Cell

Information

PROPERTY INFORMATION 60.22 Acres

Location

From Farley, Iowa, south 4 miles on Farley Road to farm on left or from Cascade, Iowa, go north on Farley Road 6-1/2 miles to farm on right.

Legal Description

Lot 3 of Gertrude Urbain Acres (Exact legal description to be taken from abstract)

Real Estate Taxes

Taxes Payable 2015-2016: \$1,605 *(est.)* Net Taxable Acres: 57.74 Tax Per Net Tax. Ac.: \$27.80

CRP Contracts None

Land Description

Gently Rolling

Buildings/Improvements None

FSA Data

Part of Farm Number: 483 Tract Number: 604 Crop Acres: 40 m/l Corn Base: 41.3 Yield: 157

* Crop acres and bases are estimated. Local FSA Office will determine final acres and bases

Soil Types/Productivity

Primary soils are Bassett, Racine and Schley. See soil map for more details.

- CSR2: 63.2 per Agri Data Inc. 2014
 Based on crop acres
- CSR: 56.4 per Agri Data Inc. 2014 Based on crop acres





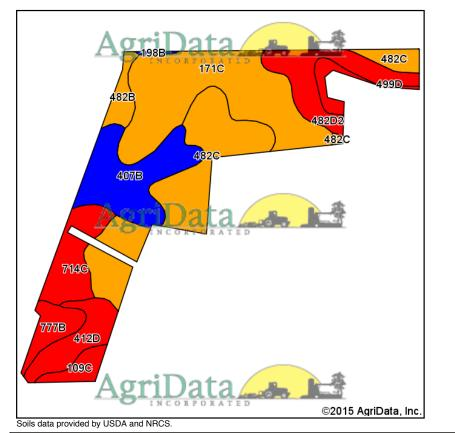





Michael W. McDonough Iowa Licensed Real Estate Broker 202 West 1st Street, Suite 150 Monticello, Iowa 52310 319-465-4761 Office

319-480-0303 Cell

Soils Map - CSR2





Maps Provided By:

© Agridata, Inc. 2015

Area S Code	Symbol: IA061, Soil Area Version: 17 Soil Description	Acres	Percent of field	CSR2 Legend	Non-Irr Class *c	CSR2**	CSR
171C	Bassett loam, 5 to 9 percent slopes	10.65	26.6%	Ű		80	66
482C	Racine loam, 5 to 9 percent slopes	9.64	20.0%		llle	75	
407B	Schley loam, 1 to 4 percent slopes	5.59	14.0%		llw	81	71
482D2	Racine loam, 9 to 14 percent slopes, moderately eroded	3.76	9.4%		Ille	47	54
714C	Winneshiek loam, 20 to 30 inches to limestone, 3 to 9 percent slopes	3.06	7.6%		llle	37	38
412D	Sogn loam, 9 to 18 percent slopes	2.62	6.6%		VIs	5	5
777B	Wapsie loam, 2 to 7 percent slopes	1.57	3.9%		lle	42	46
482B	Racine loam, 2 to 5 percent slopes	1.06	2.7%		lle	80	81
109C	Backbone fine sandy loam, 5 to 9 percent slopes	1.04	2.6%		IVs	31	15
499D	Nordness silt loam, 9 to 18 percent slopes	0.91	2.3%		VIs	5	5
198B	Floyd loam, 1 to 4 percent slopes	0.10	0.2%		llw	89	76
Weighted Average						63.2	56.4

Area Symbol: IA061, Soil Area Version: 17

**IA has updated the CSR values for each county to CSR2.

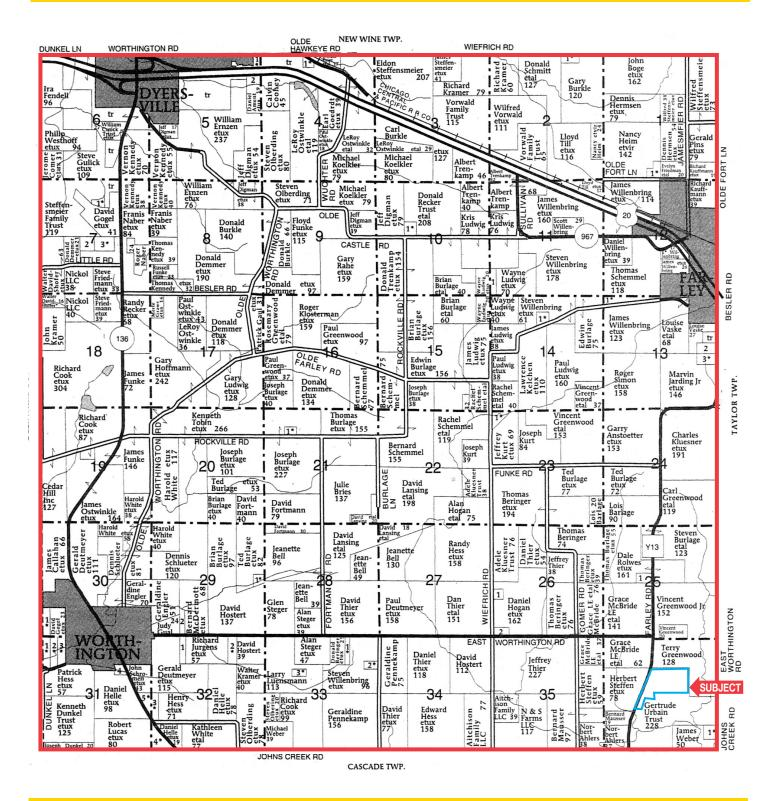
*c: Using Capabilities Class Dominant Condition Aggregation Method

Soils data provided by USDA and NRCS.



Michael W. McDonough Iowa Licensed Real Estate Broker 202 West 1st Street, Suite 150 Monticello, Iowa 52310 319-465-4761 Office 319-480-0303 Cell

Dodge Plat Map



Michael W. McDonough Iowa Licensed Real Estate Broker 202 West 1st Street, Suite 150 Monticello, Iowa 52310 319-465-4761 Office

319-480-0303

Cell

319-465-4761 www.mcdonoughsales.com

TICELLO

MO

IOWA





Michael W. McDonough Iowa Licensed Real Estate Broker 202 West 1st Street, Suite 150 Monticello, Iowa 52310 319-465-4761 Office 319-480-0303 Cell